REPORT OF THE COMMITTEE ON ZONING AND PLANNING

Voting Members:

Brandon J.C. Elefante, Chair; Esther Kia'āina, Vice-Chair; Radiant Cordero, Calvin K.Y. Say

> Committee Meeting Held August 31, 2022

Honorable Tommy Waters Chair, City Council City and County of Honolulu

Mr. Chair:

Your Committee on Zoning and Planning, to which was referred Bill 49 (2022) entitled:

"A BILL FOR AN ORDINANCE RELATING TO THE TRANSIT-ORIENTED DEVELOPMENT SPECIAL DISTRICT,"

transmitted by Departmental Communication 578 (2022), dated August 1, 2022, and which passed First Reading at the Council meeting on August 10, 2022, reports as follows:

The purpose of Bill 49 (2022) is to amend the Land Use Ordinance ("LUO") to add three transit-oriented development ("TOD") rail station areas in the Aiea-Pearl City Neighborhood TOD Plan area to the TOD special district; add new TOD Special District regulations based on specific recommendations in the Aiea-Pearl City Neighborhood TOD Plan; and modify existing TOD special district regulations based on past experience implementing the TOD special district. The three rail station areas are: Halaulani (Leeward Community College), Waiawa (Pearl Highlands), and Kalauao (Pearlridge).

The Bill proposes amendments to provisions relating to maximum setback, tower separation, view corridors, building orientation, coastal hazards, height and density bonuses, and parking location. In addition, the Bill makes conforming amendments for clarification purposes and to reflect legislative changes pursuant to Ordnance 17-54, Ordinance 20-40, and Ordinance 20-41.

CITY COUNCIL

CITY AND COUNTY OF HONOLULU HONOLULU, HAWAII

SEP 7 2022 ADOPTED ON

REPORT OF THE COMMITTEE ON ZONING AND PLANNING

Voting Members:
Brandon J.C. Elefante, Chair; Esther Kia'āina, Vice-Chair;
Radiant Cordero, Calvin K.Y. Say

Committee Meeting Held August 31, 2022 Page 2

Your Committee finds that the Planning Commission, after a public hearing held on July 13, 2022, at which no public or written testimony was received on the proposed LUO amendment, voted unanimously (5 ayes) to recommend approval of the proposal in concurrence with the recommendation of the DPP in the attachment to Departmental Communication 578 (2022).

At your Committee's meeting on August 31, 2022, the Department of Planning and Permitting ("DPP") Transit-Oriented Development ("TOD") Administrator gave a brief presentation on the Bill and responded to questions from Councilmembers. DPP representatives testified in support of the proposed CD1 version of the Bill. A representative from the Honolulu Authority for Rapid Transportation ("HART") responded to questions from Councilmembers regarding potential rail parking at Leeward Community College since the completion of the Pearl Highlands parking garage is uncertain.

At your Committee's meeting on August 31, 2022, the Chair of the Pearl City Neighborhood Board No. 21 testified in support of the Bill. The University of Hawaii testified in support and offered comments on the Bill. The Cares Community and Relationships Exchange Services also offered comments on the Bill.

Your Committee received written testimony from the University of Hawaii and Cares Community and Relationships Exchange Services submitting comments on the Bill. One individual also submitted comments on the Bill.

CITY COUNCIL

CITY AND COUNTY OF HONOLULU HONOLULU, HAWAII

SEP 7 2022

REPORT OF THE COMMITTEE ON ZONING AND PLANNING

Voting Members:

Brandon J.C. Elefante, Chair; Esther Kia'āina, Vice-Chair; Radiant Cordero, Calvin K.Y. Say

> Committee Meeting Held August 31, 2022 Page 3

Your Committee has prepared a CD1 version of the bill that makes the following amendments:

A. In SECTION 4 of the bill:

- 1. Amends ROH Section 21-9.100-5(b)(1) to provide that eligible zoning lots for IPD-T projects must be located within the proposed TOD special district as shown in the maps and figures for the applicable neighborhood TOD plan. Deletes provisions relating to situations where a neighborhood TOD plan for the station area has not yet been adopted by the Council. (The Council has adopted all eight of the neighborhood TOD plans (East Kapolei, Waipahu, Aiea-Pearl City, Halawa, Airport, Kalihi, Downtown, and Ala Moana) within the City's jurisdiction. The Kakaako Neighborhood TOD Plan is under the jurisdiction of the Hawaii Community Development Authority.)
- Deletes ROH Section 21-9.100-5(b)(2), which provides that if a 2. neighborhood TOD plan for the area has not yet been adopted by the Council, eligible zoning lots for IPD-T projects must be located within 0.5 miles of a rail station. Renumbers subsequent subdivisions.
- 3. Amends renumbered ROH Section 21-9.100-5(b)(2) to delete the last sentence, which refers to rail station areas with and without a neighborhood TOD plan.

CITY COUNCIL

CITY AND COUNTY OF HONOLULU HONOLULU, HAWAII

SEP 7 2022 ADOPTED ON

REPORT OF THE COMMITTEE ON ZONING AND PLANNING

Voting Members:

Brandon J.C. Elefante, Chair; Esther Kia'āina, Vice-Chair; Radiant Cordero, Calvin K.Y. Say

Committee Meeting Held August 31, 2022 Page 4

- 4. Amends renumbered ROH Section 21-9.100-5(b)(3) to provide that multiple zoning lots that are a part of an approved single IPD-T project will be treated as one zoning lot for purposes of the project without requiring separate approval for consolidation of the zoning lots pursuant to Chapter 22 (instead of without requiring a separate CUP-minor for the joint development of multiple zoning lots).
- B. In SECTION 5 of the bill, amends ROH Section 21-9.100-8(a)(3)(D)(vii) to provide that buildings above 40 feet in height must <u>be oriented with the long axis aligned in a mauka-makai direction</u> (instead of requiring that buildings above 40 feet in height avoid a long axis aligned in an ewa-Diamond Head direction).
- C. In SECTION 6 of the bill, amends ROH Section 21-9.100-10(a)(1) to provide that multiple zoning lots that are a part of an approved single PD-T project will be treated as one zoning lot for purposes of the project without requiring separate approval for consolidation of the zoning lots pursuant to Chapter 22 (instead of without requiring a separate CUP-minor for the joint development of multiple zoning lots).
- D. Makes miscellaneous technical and nonsubstantive amendments.

Your Committee believes that additional public testimony at the public hearing recommended herein to be scheduled on this bill will provide further assistance to your Committee and to the Council in their deliberations on this bill.

CITY COUNCIL

CITY AND COUNTY OF HONOLULU HONOLULU, HAWAII

SEP 7 2022

REPORT OF THE COMMITTEE ON ZONING AND PLANNING

Voting Members:

Brandon J.C. Elefante, Chair; Esther Kia'āina, Vice-Chair; Radiant Cordero, Calvin K.Y. Say

Committee Meeting Held August 31, 2022 Page 5

Your Committee on Zoning and Planning recommends that Bill 49 (2022) pass Second Reading in the form attached hereto as Bill 49 (2022), CD1, be scheduled for public hearing, and be referred back to Committee. (Ayes: Cordero, Elefante, Kiaʻāina, Say – 4; Noes: None.)

Respectfully submitted,



CITY COUNCIL

CITY AND COUNTY OF HONOLULU HONOLULU, HAWAII

SEP 7 2022



ORDINANCE		
BILL	49 (2022), CD1	

RELATING TO THE TRANSIT-ORIENTED DEVELOPMENT SPECIAL DISTRICT.

BE IT ORDAINED by the People of the City and County of Honolulu:

SECTION 1. Purpose. The purpose of this ordinance is to expand the transit-oriented development ("TOD") special district to include three additional Honolulu Rail Transit Project station areas and to incorporate land use standards and guidelines for those areas based on the recommendations in the Aiea-Pearl City Neighborhood TOD Plan.

SECTION 2. Section 21-9.100, Revised Ordinances of Honolulu 1990, is amended to read as follows:

"Sec. 21-9.100 Transit-oriented development (TOD) special [districts.] district.

- (a) The purpose of this section is to establish a TOD special district [around rapid transit] surrounding rail stations to encourage appropriate transit-oriented development.
- (b) The regulations applicable in the TOD special district are in addition to underlying zoning district[-] regulations and, if applicable, special district[-] regulations, and may supplement and modify the underlying regulations. If any regulation pertaining to the TOD special district conflicts with any underlying zoning district or special district regulation, the regulation applicable to the TOD special district will take precedence. [If any regulation pertaining to a TOD special district conflicts with another special district regulation or unilateral agreement in effect, the regulation applicable to the other special district or unilateral agreement in effect will take precedence.]
- (c) As used in this section:

"Active ground floor activities" means those uses and activities that will encourage pedestrian movement and activate the ground floor of buildings, including retail establishments, restaurants, personal service establishments, offices, financial institutions, lobbies for hotels or multifamily dwelling uses, galleries, theaters, and other similar uses and activities.



ORDIN	ANCE		
RII I	49 (2022)	CD1	

"Bike-walk greenway" means shared-use paths or trails for pedestrians, cyclists, and other users of non-motorized transportation modes within or adjacent to a TOD special district. Certain development standards will apply only to those zoning lots that abut the bike-walk greenway. Bike-walk greenways are identified on the exhibits set [out] forth at the end of this article.

"Community benefits" means those project elements that will mitigate impacts of greater heights or greater density or modifications to <u>TOD</u> special district development standards. Examples of community benefits include affordable housing, open space, parks, right-of-way improvements, financial contributions to existing community amenities or public uses, and facilities that enhance the pedestrian experience or improve multimodal transportation.

"IPD-T" means an interim planned development-transit project pursuant to Section 21-9.100-5.

"Key streets" means streets within a TOD special district that are most vital to facilitating a walkable, vibrant, economically active neighborhood in the direct vicinity of [the] <u>a</u> rail station. Certain development standards will apply only to those <u>zoning</u> lots fronting a designated key street. The key streets are identified on the exhibits set [out] <u>forth</u> at the end of this article.

"Nonconforming site development" means a zoning lot with structures or uses that comply with underlying zoning district standards, but are not in conformance with all of the standards of the <u>TOD</u> special district, including[,] but not limited to[,] building location, yard and setback requirements, street facades, building orientation and entrances, parking lot design and location, and bicycle parking.

<u>"PD-T" means a planned development-transit project pursuant to Section</u> 21-9.100-10.

"Rail station" means an existing or planned rail station identified in the Honolulu Rail Transit Project Environmental Impact Statement, accepted by the Governor of the State of Hawaii on December 16, 2010.

"Setback" means the distance from the property line to the front facade of a building.

"Street tree plan" means a street tree planting plan approved in accordance with the <u>city</u> "Standards and Procedures for the Planting of Street Trees."



ORDINANCE			
BILL	49 (2022)	CD1	

"TOD" means transit-oriented development.

"TOD development regulations" means the regulations establishing the permitted uses and structures and development standards within a TOD special district, which will be established by the council by ordinance, pursuant to the provisions of this section. TOD development regulations may include provisions specific to certain <u>rail</u> station areas.

"TOD special district" means that area surrounding [existing and future] rail [transit] stations along the rail alignment and designated in Section 21-9.100-12. Lands within a TOD special district are subject to TOD development regulations.

"TOD station area" or "station area" means the parcels of land around a rail [transit] station subject to the TOD development regulations. Generally, the <u>TOD</u> station area will consist of that land within approximately [one-half mile] <u>0.5 miles</u> of the related [transit] rail station, which is roughly the distance of a 5- to 10- minute walk from the station, as identified on the exhibits set [out] forth at the end of this article."

SECTION 3. Section 21-9.100-2, Revised Ordinances of Honolulu 1990, is amended to read as follows:

"Sec. 21-9.100-2 Neighborhood TOD plans.

- (a) For each TOD station area or combination of station areas, the department shall prepare a neighborhood TOD plan, which serves as the basis for the creation of or amendment [of a] to the TOD special district and the TOD development regulations applicable thereto. Each neighborhood TOD plan must address, at minimum, the following:
 - (1) The general objectives for the particular TOD station area in terms of overall economic revitalization, neighborhood character, and unique community historic and other design themes. Objectives must summarize the desired neighborhood mix of land uses, general land use intensities, circulation strategies, general urban design forms, and cultural and historic resources that form the context for TOD;
 - (2) Parcels recommended to be included in the TOD special district, taking into account natural topographic barriers, extent of market interest in redevelopment, and the benefits of transit, including the potential to increase <u>rail and bus</u> transit ridership;



ORDINANCE		
BILL	49 (2022), CD1	

- (3) Recommended zoning controls, including architectural and community design principles, open space requirements, parking standards, and other modifications to existing zoning requirements, or the establishment of new zoning [precincts,] districts, as appropriate, including density incentives. Prohibition of specific uses must be considered. Form-based zoning may be considered;
- (4) Preservation of existing affordable housing and potential opportunities for new affordable housing, and as appropriate, with supportive services;
- (5) Preservation of existing healthcare services. For purposes of this subdivision, "healthcare services" means the furnishing of medicine, medical or surgical treatment, nursing, hospital service, dental service, optometrical service, complementary health services, or any other necessary services of like character intended to prevent, alleviate, cure, or heal human illness, physical disability, or injury;
- (6) Mitigating gentrification of the community;
- (7) Consideration of flood hazards, including coastal hazards such as sea level rise, which may affect neighborhood infrastructure and land; and
- [(7)](8) The general direction on implementation of the recommendations, including the phasing, timing, and approximate cost of each recommendation, as appropriate, and new financing opportunities that [should] may be pursued.
- (b) The process of creating neighborhood TOD plans must be inclusive, open to residents, businesses, landowners, community organizations, government agencies, and others.
- (c) The process must consider population, economic, and market analyses, and infrastructure analyses, including capacities of water, wastewater, and roadway systems. Where appropriate, public-private partnership opportunities must be investigated.
- (d) The neighborhood TOD plan must be consistent with the applicable regional development plan.



ORDINANCE	
BILL	49 (2022), CD1

- (e) To the extent practical, the neighborhood TOD plan must be consistent with any applicable special area plan or community master plan, or make recommendations for revisions to these plans.
- (f) The neighborhood TOD plan must be submitted to the council and approval of the plan will be by council resolution, with or without amendments.
- (g) The primary design objectives of the Waipahu Neighborhood TOD Plan are as follows: [-]
 - [(1) The Waipahu Neighborhood TOD Plan was adopted by the council via Resolution No. 14-47, CD1, on April 16, 2014. It includes the West Loch and Waipahu Transit Center station areas.
 - (2) The Waipahu Transit Center station area reflects]
 - (1) <u>Maintain</u> Waipahu's heritage as a former sugar plantation town[. The area is generally] in the Pouhala (Waipahu Transit Center) station area;
 - (2) <u>Maintain the area's</u> low-rise [in] character and [contains a] wide range of uses[. The plan envisions the retention of the];
 - (3) Retain the area's historic low-rise character while providing new retail, office, and residential opportunities in a walkable, mixed-use setting in the areas along Waipahu Depot [Road] Street and Farrington Highway[-];
 - [(3) Development] (4) Concentrate development in the [West Loch] Hoaeae (West Loch) station area [will be concentrated] in the area adjacent to the [transit] rail station along Farrington Highway and Leoole Street[-]; and
 - (5) [The plan envisions] Encourage a higher density commercial center with mixed-use buildings along Farrington Highway, while Leoole and Leoku Streets serve as pedestrian-oriented streets with active ground floor activities and pedestrian access to the Pearl Harbor Historic Trail.
- (h) The primary design objectives of the Aiea-Pearl City Neighborhood TOD Plan are as follows:
 - (1) <u>Develop the Kalauao (Pearlridge) station area as a major urban center and regional destination with opportunities for new high-density residential</u>



ORDINANCE		
BILL	49 (2022). CD1	

and commercial development that enhance access and views to the area's natural features;

- (2) Preserve views of Pearl Harbor from Kaonohi Street;
- (3) Create additional housing units, improved access and amenities along the Pearl Harbor Historic Trail, and new waterfront open spaces in the area makai of Kamehameha Highway:
- (4) Transform the existing parking lots and low-density commercial uses near the Waiawa (Pearl Highlands) station area into a walkable, pedestrian-oriented environment by allowing new high-density development;
- Promote the area as an attractive place to live and work by emphasizing and improving amenities like the Pearl Harbor Historic Trail, the University of Hawaii Urban Garden Center, and the wide variety of local shopping and dining:
- (6) Improve access to regional transportation options, especially pedestrian and bicycle access to the Pearl Harbor Historic Trail from public streets; and
- Promote the vision of the Halaulani (Leeward Community College) station area as a college-oriented neighborhood that provides new housing, services, transportation options, and gathering places for students, faculty, and area residents."

SECTION 4. Section 21-9.100-5, Revised Ordinances of Honolulu 1990 ("Interim planned development-transit (IPD-T) projects"), as amended by Ordinance 20-40 and Ordinance 20-41, is amended by amending subsection (b) to read as follows:

- "(b) Eligible zoning lots. IPD-T projects may be permitted on zoning lots that meet the following standards:
 - (1) [Where an approved neighborhood TOD plan exists for the area, the site]

 The zoning lot must be [included] located within the proposed TOD special district as shown in the maps and figures [showing the proposed special district in the plan. Where a neighborhood TOD plan has not yet been adopted by the city council, the site must be included in the maps and figures showing the anticipated special district included in the draft neighborhood TOD plan at the time the application for the principal project



ORDINANCE		
BILL	49 (2022), CD1	

is submitted to the department and accepted as complete;] for the applicable neighborhood TOD plan;

- [(2) Except as provided in subdivision (3), where there is no TOD plan for a station area, a portion of the zoning lot must be within a one half-mile radius of a planned HRTP station, as approved by the Honolulu Authority for Rapid Transportation. For purposes of this section, the minimum-distance requirement is measured as the shortest straight line distance between the edge of the station area and the zoning lot lines of the project site;
- (3)](2) For public housing projects, a portion of a zoning lot must be within [a-one-mile radius] 1 mile of a [planned HRTP] rail station[. This is applicable to station areas with and without a neighborhood TOD plan];
- [(4)](3) The minimum project size is 20,000 square feet. Multiple zoning lots may be part of a single IPD-T project if [all of the lots are under single owner or lessee holding leases with a minimum of 30 years remaining in their terms] the owners, lessees, developers, or other designated representatives, including but not limited to a board or association of homeowners, condominium owners, timeshare owners, or cooperative housing owners, in lieu of individual owners, consent. Zoning lots may be added to or removed from existing IPD-T projects upon the application of the owners, lessees, developers or other designated representatives of the zoning lots to be added or removed with the written consent of the original applicant for the existing IPD-T project, or its successor. Applications for the addition or removal of zoning lots will be processed in accordance with other applicable regulations of this chapter. Zoning lots to be removed from an IPD-T project must comply with all zoning regulations applicable to that zoning lot separate from the IPD-T project. Multiple zoning lots in a single IPD-T project must be contiquous[-]: provided that zoning lots that are not contiguous may be part of a single <u>IPD-T</u> project if all the following conditions are [met:] satisfied:
 - (A) The <u>zoning</u> lots are not contiguous solely because they are separated by a street or right-of-way, [such] <u>so</u> that if the street were <u>to be</u> removed, the <u>zoning</u> lots would be adjacent to each other; and



ORDINANCE			
DILI	49 (2022)	CD4	

(B) Each noncontiguous portion of the <u>IPD-T</u> project[,] <u>site</u>, whether comprised of a single <u>zoning</u> lot or multiple contiguous <u>zoning</u> lots, has a minimum area of 10,000 square feet.

When [a] an IPD-T project consists of noncontiguous zoning lots as provided [above,] in this subdivision, pedestrian walkways, improved streetscapes, or functional design features connecting the separated lots are strongly encouraged to unify the project site. Multiple zoning lots that are part of an approved single IPD-T project will be considered and treated as one zoning lot for purposes of the project, [and no separate conditional use permit minor for a joint development of multiple lots is required;] without requiring separate approval for consolidation of the zoning lots pursuant to Chapter 22.

- [(5)](4) The <u>IPD-T</u> project site must be entirely within the state-designated urban district;
- [(6)](5) All eligible zoning lots must be within the apartment, apartment mixed use, business, business mixed use, resort, industrial, or industrial-commercial mixed use districts; provided that this subdivision does not apply to landscape lots, right-of-way lots, or other lots utilized for similar utilitarian (infrastructure) purposes; and
- [(7)](6) The TOD special district will be established incrementally, with station areas being added to the TOD special district as the council approves the neighborhood TOD plans and as the subsequent TOD special district regulations are added to this chapter to reflect each TOD station area. Upon the establishment of the TOD special district and its related development regulations, all zoning lots within the station areas that are added to the TOD special district will no longer be eligible for [this interim] an IPD-T permit, but must henceforth comply with all applicable TOD special district regulations and requirements [enumerated by] set forth in this chapter; provided that any application for an IPD-T project that has received council approval of its conceptual plan prior to the date of enactment of the ordinance expanding the TOD special district to the station area where the project site is located will continue to be processed under and be subject to this section and the applicable use and development standards [approved] allowed under the approved conceptual plan."



ORDINANCE		

A BILL FOR AN ORDINANCE

SECTION 5. Section 21-9.100-8, Revised Ordinances of Honolulu 1990 ("General requirements and development standards"), as amended by Ordinance 20-41, is amended by amending subsections (a), (b), and (c) to read as follows:

- "(a) Site [Development and Design Standards.] development and design standards.

 Development standards are as established for the underlying base zoning district except as provided below.
 - (1) Density and height.
 - (A) The maximum FAR is as prescribed by the underlying zoning district, unless modified through a special district permit or PD-T permit, through which an applicant may seek approval to exceed the base FAR up to a maximum FAR as follows:

	BMX-3 and B-2 Districts	Apartment and Apartment Mixed Use Districts	Industrial and Industrial Mixed Use Districts
Base FAR	2.5	Refer to Table 21-3.3	Refer to Table 21-3.5
Maximum FAR with [Major] <u>Minor Special District</u> Permit	3.5	1.2 x Base FAR	1.2 x Base FAR
Maximum FAR with PD-T [Permit] <u>Approval</u>	7.0	2.0 x Base FAR	2.0 x Base FAR

- (B) The open space bonus provisions of [Section] Sections 21-3.110-1(c) and 21-3.120-2(c) are not applicable.
- (C) In the apartment mixed use districts, the maximum commercial use density and location provisions of Section 21-3.90-1(c) and Table 21-3.3 may be modified through a special district permit [where] if the proposed development meets the objectives of the TOD special district, as enumerated in Section 21-9.100-6.
- (D) Height. [The] For maximum height not prescribed in this chapter, the allowable height is as prescribed on the zoning map, unless



ORDINANCE		
BILL	49 (2022), CD1	

modified through a special district or PD-T permit. [Through a special district or PD-T permit, an] An applicant may seek approval to exceed the base height up to the parenthetical [number] height identified as the bonus height limit on the zoning map[. A PD-T permit is required for projects seeking a bonus height that exceeds the lesser of 50 percent of the total bonus height available, or 50 feet.] as follows:

Maximum Height with Minor Special District Permit	60 feet over the base height limit; or twice the base height limit, whichever is less
Maximum Height with Major Special District Permit	120 feet over the base height limit; or three times the base height limit, whichever is less
Maximum Height with PD-T Approval	More than 120 feet over the base height limit; or more than three times the base height limit, whichever is less

- (E) Where a TOD special district permit is sought to achieve height or density bonuses, the degree of flexibility requested must be [reasonably related] commensurate to the community benefits the development will provide for the enhancement of the [TOD] surrounding area. The highest degree of flexibility may be authorized for those projects that demonstrate:
 - (i) The provision of measures or facilities, or both, to promote a highly functioning, safe, interconnected, multimodal circulation system, supporting easy access to, and effective use of the <u>rail and bus</u> transit system on a pedestrian scale;
 - (ii) The provision of open space, particularly usable, safe, and highly accessible public accommodations, gathering spaces, or parks, either [on site,] onsite, within the TOD station area, or at a public park or gathering space within 400 feet of the same TOD station area boundary; and
 - (iii) An appropriate mix of housing and unit types, particularly affordable for-sale or rental housing, or both, located on the project site or within the same <u>rail</u> station area as the project site. [Where the project proposes more than 10 residential dwelling or lodging units, or both, the affordable for-sale or



ORDIN	IANCE	
BILL	49 (2022), CD1	

rental units] Affordable housing provided as a community benefit under this paragraph must be in addition to the affordable housing requirements of Chapter 38[-], which are based on a percentage of the total number of dwelling units in the principal project, and include higher percentages for IPD-T, PD-T and TOD special district projects seeking bonus height or density, or both.

The above notwithstanding, the completed project must be able to contribute positively to the economic enhancement of the affected area and the city, particularly with regard to providing a broad mix of uses, diverse housing, and diverse employment opportunities, including[¬] but not limited to[¬] whether the construction workforce employed on all phases of the project will be paid no less than the prevailing minimum wages established for public works projects pursuant to HRS Chapter 104.

- (F) When an applicant seeks to exceed the base height or density through a special district permit, the following conclusions must be made:
 - (i) Additional project elements that provide community benefits beyond what would otherwise be required have been incorporated into the project plan, as described in Section 21-9.100-9(e);
 - (ii) The increase in height or FAR is reasonably related to the level of community benefits provided;
 - (iii) The additional FAR or height will not be detrimental to the quality of the neighborhood character or urban design, and will not negatively impact any adopted public views; and
 - (iv) The provision of community benefits in conjunction with the increase in FAR or height will further the goals and objectives of the TOD special district and the applicable neighborhood TOD plan.
- (2) Building area. Within the TOD special district, the building area standard for zoning lots in the apartment mixed-use and industrial mixed-use



ORDINANCE	

A BILL FOR AN ORDINANCE

districts, as set forth in Tables 21-3.3 and 21-3.5, respectively, are not applicable.

- (3) Yards, setbacks, street facade, and building placement.
 - (A) Required yards (in feet) in a TOD special district are as follows:

Required Yard Standards		B-2 and BMX-3 Districts	Apartment and Apartment Mixed Use Districts	Industrial and Industrial Mixed Use Districts
Minimum Front Setback ¹	All Streets	5 ⁽⁺⁾		
Maximum Front Setback ¹	Non-Key Street	<u>10</u>	Ne	one
	Key Street	10	15	10
	[Non-Key-Street	10	N/A	N/A]
	<u>Highway²</u>		<u>15</u>	

Front [yard may be reduced,] setbacks may be modified pursuant to [requirements in] Section 21-9.100-8(a)(3)(C).

- (B) The maximum setback must be measured from the front property line to the exterior face of the building. See Figures 21-9.3 and 21-9.4.
- (C) The minimum and maximum front setbacks may be modified as follows:
 - (i) Buildings may encroach into the front yard provided:
 - [(i)](aa) A paved public sidewalk at least [eight] 8 feet in width fronts the building; or
 - [(ii)](bb) Other buildings on the same block and sharing the same street frontage are set back less than [five] 5 feet from the property line, and the proposed building location will match the existing [setback(s)] setbacks

² For purposes of this subdivision, "highway" refers to Farrington Highway or Kamehameha Highway. This provision prevails where there are other maximum front setbacks.



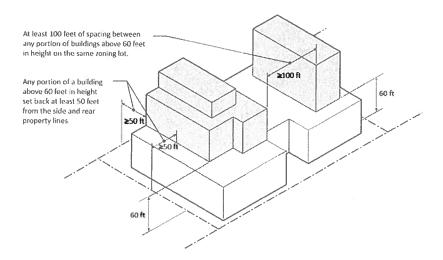
ORDINA	NCE	
RILI A	19 (2022), CD1	

so that the proposed building facade creates a consistent building alignment.

- (ii) Buildings may be located beyond the maximum setback if the additional setback is necessary to provide for a tree within the property because it is not feasible to provide for street trees within the adjacent right-of-way due to limitations such as the location of existing infrastructure.
- (D) Street facade and building placement.
 - (i) On corner zoning lots fronting at least one key street, buildings must be located within 30 feet of such corner. See Figure 21-9.5.
 - (ii) On a <u>zoning</u> lot with a street frontage of 100 feet or less per frontage, the ground floor building facade must be placed within the maximum front setback for at least 75 percent of the linear street frontage. See Figure 21-9.6.
 - (iii) On a zoning lot with a street frontage greater than 100 feet per frontage, the ground floor building facade must be placed within the maximum front setback for at least 65 percent of the linear street frontage. See Figure 21-9.7.
 - (iv) Where a zoning lot fronts two or more key streets, the applicant may designate one of the streets or corners for purposes of street facade and building placement. The structure must be placed within the maximum setback on at least one key street. Setback improvements must be provided along all key street frontages, as set forth in Section 21-9.100-8(a)(3)(E). See Figures 21-9.8 and 21-9.9.
 - Any portion of a building above 60 feet in height must be set back at least 50 feet from the side and rear property lines, and spaced at least 100 feet from any portion of other buildings above 60 feet in height on the same zoning lot, as depicted in the following illustration:



ORDINANCE	



- (vi) To preserve important views, no structures greater than 3 feet in height, except for open work fences, may be constructed in the areas identified as view corridors in the Section 21-9.100-12 exhibits. The director may approve uses and structures allowed in standard required yards; provided that no views will be adversely impacted.
- (vii) Buildings above 40 feet in height must be oriented with the long axis aligned in a mauka-makai direction.
- (E) Setback improvements.
 - (i) For structures within 15 feet of the property line with commercial or industrial uses on the ground floor, the setback area between the property line and the building facade must be improved with a combination of hardsurface, landscaping that does not obstruct pedestrian access to the setback area, and pedestrian amenities, such as outdoor dining, benches and publicly accessible seating, shade trees, portable planters, trash and recycling receptacles, facilities for recharging electronic devices, Wi-Fi service, bicycle facilities, or merchandising displays.
 - (ii) Awnings and other sunshade devices may exceed the 36-inch horizontal projection limit established in Section 21-4.30(b), and may encroach into the right-of-way;



ORDIN	NANCE	
BILL	49 (2022)	. CD1

provided that they meet all requirements of the building codes and do not conflict with any street tree requirements.

- [(ii)](iii) For ground-floor residential uses, covered porches, stoops, or lanais may encroach into the required front yard. Other portions of the front yard must be landscaped, except for necessary access drives and walkways.
- (F) For zoning lots on key streets in the apartment mixed-use districts, walls and fences located between the property line and the front facade of a building set back 15 feet or less must not exceed [three] 3 feet in height.
- (G) Where a side yard, rear yard, or zoning district boundary line abuts a designated bike-walk greenway, a 10-foot setback must be provided. This setback area must be landscaped or improved with a combination of hardsurface, landscaping, and pedestrian amenities, such as benches, shade trees, water fountains, or bicycle facilities to enhance the greenway user experience. The setback area may also be used for convenience or commercial purposes that support the users of the bike-walk greenway, such as outdoor dining, merchandise displays, bicycle repair stations, and refreshment kiosks. No fences, [other than] except for openwork fences that do not exceed [four] 4 feet in height, may be erected within the 10-foot setback area. For the purposes of this section, "openwork" means at least 50 percent open.
- (H) If a street tree plan or TOD special district street tree plan exists for the street that fronts the project, the applicant [must] shall install street trees, as required by the director.
- (I) The standards of this subdivision may be modified through a special district permit [where] if at least one of the following conclusions [ean] may be made:
 - (i) Irregular property lines, zoning lot configuration, coastal hazards as projected using best available science, or topography of the [site] zoning lot render the yards, setbacks, street façade [and], or building placement standards infeasible;



ORDIN	IANCE
BILL	49 (2022), CD1

- (ii) The existing built environment is arranged in such a way that the yards, setbacks, street facade, [and] or building placement standards are incompatible or unreasonable, and better overall design [ean] may be achieved by following existing development patterns; or
- (iii) The proposed building placement provides for publicly accessible, highly usable parks or gathering spaces, and will not detract from the purposes of the <u>TOD</u> special district.
- (4) Building orientation and entrances.
 - (A) Building facades must be predominantly oriented to and parallel with the street, property line, or adjacent public spaces. A primary building entrance must be placed on that street frontage. See Figures 21-9.10 through 21-9.12.
 - (B) Where multiple businesses are located along the front facade of the ground floor of a building, each establishment must have a separate entrance on that street frontage.
 - (C) At least one entrance must be placed every 50 feet of the building facade facing a street or pedestrian plaza.
 - (D) [These] The requirements of this subdivision may be modified through a special district permit if irregular property lines, zoning lot configuration, or topography of the [site] zoning lot renders them infeasible.
- (5) Building transparency, blank wall limits, and required openings for ground-floor facades.
 - (A) Building facades within 20 feet of a front or street-facing property line must contain windows, doors, or other openings for at least 60 percent of the building facade area located between 2.5 and 7 feet above the level of the sidewalk. See Figure 21-9.13. Blank walls [cannot] must not extend for more than 25 feet in a continuous horizontal plane without an opening on the ground floor of a building, provided[:] that:



ORDIN	ANCE		
	40 4000	 _	

- (i) Along key streets, this provision applies to all buildings, except for the portions of a building with residential dwelling units on the ground floor. Residential lobbies are subject to the transparency standard; and
- (ii) Along non-key streets, structures with residential or industrial uses on the ground floor are exempt from this standard.
- (B) Openings fulfilling this requirement must be designed to provide views into work areas, display areas, sales areas, lobbies, or similar active spaces, or into window displays that are at least [three] 3 feet deep.
- (C) Modifications to the building transparency standard may be approved through a special district permit; provided[:] that:
 - (i) The proposed use has unique operational characteristics for which the required windows and openings are incompatible, such as in the case of a cinema or theater; and
 - (ii) Street-facing building facades will exhibit architectural relief and detail, and will be enhanced with landscaping and street furniture, or provide canopies and awnings in such a manner as to create visual interest at the pedestrian level and activate the sidewalk area.
- (6) Pedestrian walkways. Walkways with a minimum [five-foot] 5-foot unobstructed width must be provided according to the following standards:
 - (A) Pedestrian walkways must create internal connections by connecting all buildings on a [site] zoning lot to each other, to [ensite] onsite automobile and bicycle parking areas, and to any [ensite] onsite open space areas or pedestrian amenities. See Figures 21-9.14 and 21-9.15;
 - (B) Pedestrian walkways must connect the principal pedestrian entryway to a sidewalk on each street frontage;
 - (C) Direct and convenient access must be provided to neighboring properties from commercial and mixed use developments on zoning lots one acre or more in size whenever possible; and



ORDIN	IANCE		
RILI	49 (2022)	CD4	

- (D) Where walkways cross or are parallel to driveways, parking areas, or loading areas, they must be clearly identifiable through the use of different paving materials or other visual markings.
- (b) Specific [Use Development Standards.] use development standards.
 - (1) [All new development proposing more than 10 residential dwelling or lodging units, or both,] Projects must satisfy the applicable affordable housing requirements of Chapter 38.
 - (2) Outdoor dining areas are subject to the following:
 - (A) A planter or hedge of not more than [30 inches] 2.5 feet in height may be provided in the required yard to define the perimeter of the outdoor dining area;
 - (B) Outdoor dining facilities are limited to chairs, tables, serving devices, and umbrellas. When umbrellas are used, they will not be counted against open space calculations; and
 - (C) Outdoor dining areas must not be used after 11:00 p.m. or before 7:00 a.m.
- (c) Vehicle parking, loading, and bicycle parking.
 - (1) [Effective December 1, 2025, at-grade] At-grade parking spaces and parking on the ground floor of any structure must not be located within 40 feet of any front property line. See Figures 21-9.8 and 21-9.9. Exceptions may be granted with the approval of a special district permit if the director determines that:
 - (A) Buildings are built as close as possible to the public sidewalk; and
 - (B) The site is small and constrained such that underground, structured, and surface parking located more than 40 feet from the street frontage could not be accommodated.
 - (2) Service areas and loading spaces must be located at the side or rear of the site. This requirement may be modified through a special district



ORDII	NANCE
BILL	49 (2022), CD1

- permit if the director determines that the size and configuration of the zoning lot make such a requirement infeasible.
- (3) Vehicular access must be provided from a secondary street wherever possible and located where it is least likely to impede pedestrian circulation, as approved by the appropriate agencies.
- (4) The ground floor of parking structures on all streets must be designed and used for active ground floor activities within 40 feet of the front property line."

SECTION 6. Section 21-9.100-10, Revised Ordinances of Honolulu 1990 ("Planned development-Transit (PD-T) projects"), is amended by amending subsections (a), (b), and (c) to read as follows:

- "(a) Eligibility. PD-T projects may be permitted on zoning lots that meet the following standards:
 - (1) PD-T projects are permitted on zoning lots with a minimum [project size] area of [at least one acre] 20,000 square feet. Multiple zoning lots may be part of a single PD-T project if [all of the lots are under a single owner or lessee holding leases with a minimum of 30 years remaining in their terms] the owners, lessees, developers, or other designated representatives, including but not limited to a board or association of homeowners, condominium owners, timeshare owners, or cooperative housing owners, in lieu of individual owners, consent. Zoning lots may be added to or removed from existing PD-T projects upon the application of the owners, lessees, developers, or other designated representatives of the zoning lots to be added or removed with the written consent of the original applicant for the existing PD-T project, or its successor. Applications for the addition or removal of zoning lots will be processed in accordance with other applicable regulations in this chapter. Zoning lots to be removed must comply with all zoning regulations applicable to that zoning lot separately from the PD-T project. Multiple zoning lots in a single PD-T project must be contiguous; provided that zoning lots that are not contiguous may be part of a single PD-T project if all of the following conditions are [met:] satisfied:
 - (A) The <u>zoning</u> lots are not contiguous solely because they are separated by a street or right-of-way, so if the street were to be removed, the zoning lots would be adjacent to each other; and



ORDIN	NANCE		
BILL	49 (2022)	CD1	

(B) Each noncontiguous portion of the <u>PD-T</u> project, whether comprised of a single <u>zoning</u> lot or multiple contiguous <u>zoning</u> lots, [must have] has a minimum area of [20,000] 10,000 square feet.

When a PD-T project consists of noncontiguous zoning lots as provided [above,] in this subdivision, pedestrian walkways, improved streetscapes, or [functioning] functional design features connecting the [separated] separate zoning lots are strongly encouraged to unify the project site. Multiple zoning lots that are part of an approved single PD-T project will be considered and treated as one zoning lot for purposes of the project without requiring [a] separate [conditional use permit minor for a joint development.] approval for consolidation of the zoning lots pursuant to Chapter 22.

- (2) This subsection does not apply to landscape lots, right-of-way lots, or other lots [utilized] used for similar utilitarian (infrastructure) purposes.
- (b) Standards for [Review.] review.
 - (1) All of the development standards of a TOD special district will apply to PD-T projects, [unless] except as otherwise [noted] provided in this section. Greater height and density bonuses are available to PD-T projects and the development standards may be modified in any way that would normally be allowed through a special district permit. The degree of flexibility sought through the PD-T process must be [reasonably related] commensurate to the community benefits provided. The highest degree of flexibility may be authorized by this permit for those projects that demonstrate those standards enumerated in Section 21-9.100-8(a)(1)(E) and described in Section 21-9.100-9(b).
 - (2) PD-T projects must be generally consistent with the approved neighborhood TOD plan for the [affected] area.
- (c) Site [Development and Design Standards.] development and design standards. The standards set forth by this subsection are general requirements for PD-T projects. When applicants seek the modification of TOD special district standards, the modification must be for the purpose of accomplishing the goals and objectives of the TOD special district. Also, the modification must be commensurate with the [contributions] community benefits provided in the project



ORDINANCE			
RILI	49 (2022)	CD1	

plan, and the project must be generally consistent with the neighborhood TOD plan for the area.

- (1) Density. [Pursuant to] The maximum allowable density is specified in Section 21-9.100-8(a)(1)(A)[, the maximum allowable density will be asfollows:
 - (A) In BMX-3 and B-2 districts, the maximum FAR may be up to seven;
 - (B) In the apartment and apartment mixed use districts, the maximum FAR may be up to twice that allowed by the underlying zoning district; and
 - (C) In the IMX-1 and I-2 districts, the maximum FAR may be up to twice that allowed by the underlying zoning district.] by zoning district.
- (2) The maximum height [eannot] must not exceed the bonus height limit shown as the parenthetical number on the zoning maps.
- (3) Transitional height or height setbacks may be modified [where] if adjacent uses and street character will not be adversely affected.
- (4) PD-T projects [proposing more than 10 residential dwelling or lodging-units, or both,] must satisfy the applicable affordable housing requirements of Chapter 38. [If affordable] Affordable housing that is provided as a community benefit [to justify flexibility with respect to development-standards, the affordable housing] must be in addition to the affordable housing requirements of Chapter 38[-], which are based on a percentage of the total number of dwelling units in the principal project, and include higher percentages for IPD-T, PD-T and TOD special district projects seeking bonus height or density, or both."

SECTION 7. Section 21-9.100-11, Revised Ordinances of Honolulu 1990, is amended to read as follows:

"Sec. 21-9.100-11 TOD special [district-Project] district-project classification.

Refer to Table 21-9.8 to determine whether specific categories of projects will be classified as major, minor, or exempt. For the purposes of this section, in addition to Section 21-9.20-2(c), the term "exempt" means projects that are in full compliance with the standards and objectives of a TOD special district.



ORDINANCE	

	Table 21-9.8 TOD Special District Project Classification	
Activity/Use	Required Permit	Special Conditions
Major modification, additions, or new construction on sites one acre or more in size	M/m	Projects on key streets are major. All others will be minor, unless the director has determined that the project may result in substantial impacts.
Alterations or repair on sites one acre or more in size	E	_
Major modification, alteration, repair, additions, or new construction on sites less than one acre in size	Е	
Interior repairs, alterations and renovations to all structures	E	
Modifications to [height or] FAR	M <u>/m</u>	[Projects seeking a maximum-FAR of up to 3.5 are major. Projects seeking a bonus height that does not exceed the lesser of 50 percent of the total bonus height available, or 50 feet, are major. All other projects seeking densities or heights beyond the base limits specified in Sections 21-9.100-8(a)(1)(A) and 21-9.100-8(a)(1)(D) are PD-T.] See Section 21-9.100-8(a)(1)(A). PD-T approval may be required prior to obtaining a major permit.
Modifications to height	<u>M/m</u>	See Section 21-9.100-8(a)(1)(D). PD-T approval may be required prior to obtaining a major permit.



ORDII	NANCE
BILL	49 (2022), CD1

	Table 21-9.8 TOD Special District Project Classification	
Activity/Use	Required Permit	Special Conditions
Modification to the following standards: • Yards and setbacks • Street facade and building placement • Building orientation and entrances • Building transparency • Number of parking stalls • Location of above ground surface parking • Location of service area and loading spaces • Bicycle parking • The commercial use density and location provisions in the apartment mixed use districts • Additional commercial	m m	Where modifications to the standards are otherwise covered in a major permit, the minor permit is not required.
 Additional commercial density in the apartment mixed use districts. Reconfiguration of 		
sidewalk area		
Demolition of structures	E	
Residential units in the IMX-1 district	m	



ORDINANCE	

A BILL FOR AN ORDINANCE

41	Table 21-9.8 TOD Special District Project Classification	
Activity/Use	Required Permit	Special Conditions
Streetscape improvements, including street furniture, light fixtures, sidewalk paving, bus shelters and other elements in public rights-of-way when part of	m/E	If the director has determined that the project may result in substantial impacts to a TOD special district, a minor permit is required; otherwise exempt.
the development of a zoning lot		Where addressed as part of another permit, a minor permit is not required.
Major above-grade infrastructure improvements not covered elsewhere, including new roadways, road widenings, new substations, new parks and significant improvements to existing parks	m/E	If the director has determined that the project may result in substantial impacts to a TOD special district, a minor permit is required; otherwise exempt.
Minor above-grade infrastructure improvements not covered elsewhere; all below-grade infrastructure improvements; and all emergency and routine repair and maintenance work	E	

A special district permit is not required for activities and uses classified as exempt, as well as other project types that do not fall into one of the categories listed above. These activities and uses, however, must still conform to the applicable objectives and standards of the special district. This conformance will be determined at the building permit application stage. Pursuant to Sections 21-2.110-2, 21-9.100-8(a)(1)(A), and 21-9.100-8(a)(1)(D), PD-T approval may be required prior to obtaining a major special district permit. Where a PD-T or major special district permit are otherwise required, a separate minor special district permit is not required.

Legend: Project classification: M = Major; m = Minor; E = Exempt



ORDIN	IANCE
BILL	49 (2022), CD1

SECTION 8. Section 21-9.100-12, Revised Ordinances of Honolulu 1990, is amended to read as follows:

"Sec. 21-9.100-12 TOD special district boundaries.

- (a) The [West Loch Station] Hoaeae (West Loch) station area TOD special district boundaries are designated on Exhibit 21-9.19, set [out] forth at the end of this article.
- (b) The [Waipahu Transit Center Station] Pouhala (Waipahu Transit Center) station area TOD special district boundaries are designated on Exhibit 21-9.20, set [out] forth at the end of this article.
- (c) The Halaulani (Leeward Community College) station area TOD special district boundaries are designated on Exhibit 21-9.21, set forth at the end of this article.
- (d) The Waiawa (Pearl Highlands) station area TOD special district boundaries are designated on Exhibit 21-9.22, set forth at the end of this article.
- (e) The Kalauao (Pearlridge) station area TOD special district boundaries are designated on Exhibit 21-9.23, set forth at the end of this article."

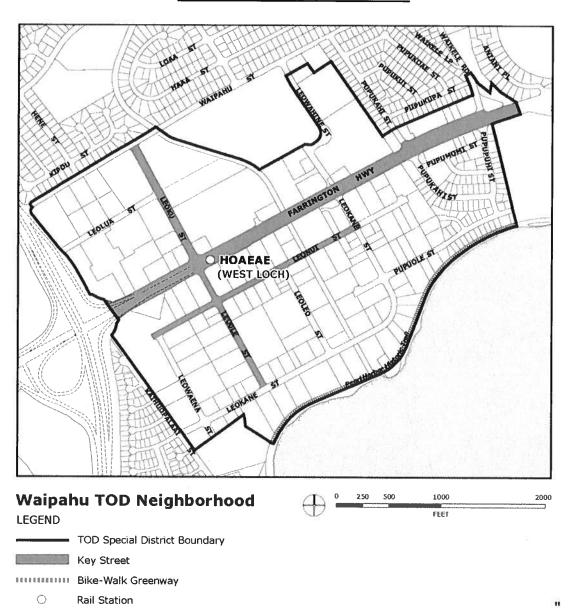


ORDINANCE	

A BILL FOR AN ORDINANCE

SECTION 9. Chapter 21, Article 9, Revised Ordinances of Honolulu 1990 ("Special District Regulations"), is amended by replacing Exhibit 21-9.19 with a new Exhibit 21-9.19 to read as follows:

"EXHIBIT 21-9.19 Hoaeae (West Loch) Station Area



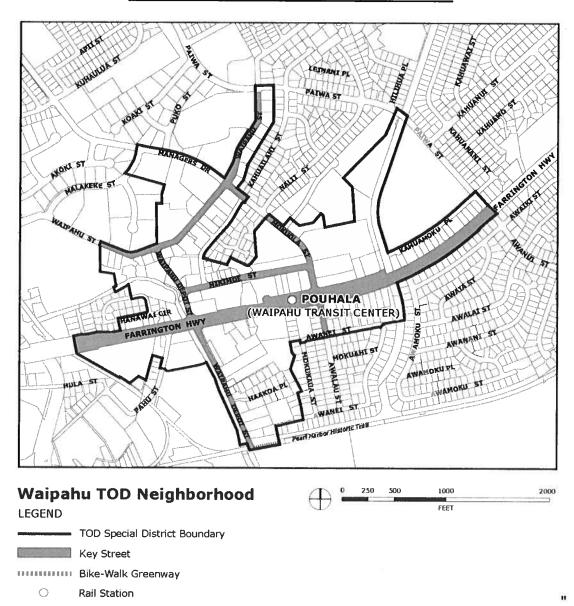


OUDINAIOE	ORDINANCE	
-----------	-----------	--

A BILL FOR AN ORDINANCE

SECTION 10. Chapter 21, Article 9, Revised Ordinances of Honolulu 1990 ("Special District Regulations"), is amended by replacing Exhibit 21-9.20 with a new Exhibit 21-9.20 to read as follows:

"EXHIBIT 21-9.20
Pouhala (Waipahu Transit Center) Station Area

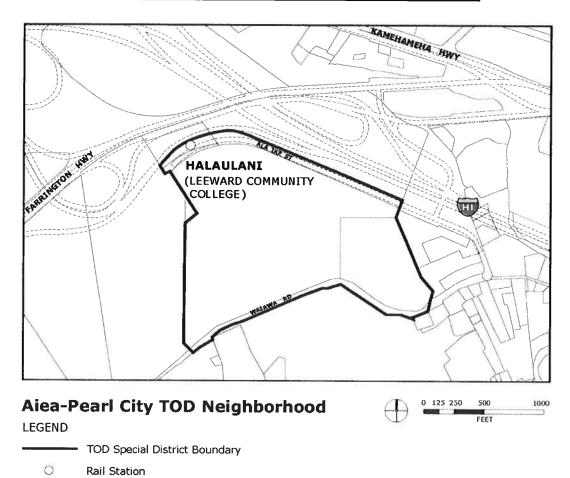




A BILL FOR AN ORDINANCE

SECTION 11. Chapter 21, Article 9, Revised Ordinances of Honolulu 1990 ("Special District Regulations"), is amended by adding a new Exhibit 21-9.21 to read as follows:

"EXHIBIT 21-9.21 Halaulani (Leeward Community College) Station Area



OCS2022-0684/8/25/2022 4:14 PM

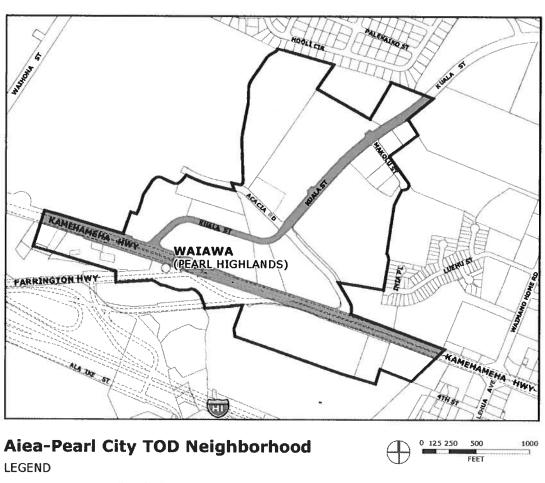


ORDINANCE	

A BILL FOR AN ORDINANCE

SECTION 12. Chapter 21, Article 9, Revised Ordinances of Honolulu 1990 ("Special District Regulations"), is amended by adding a new Exhibit 21-9.22 to read as follows:

"EXHIBIT 21-9.22 Waiawa (Pearl Highlands) Station Area



LEGEND

TOD Special District Boundary

Key Street

Rail Station

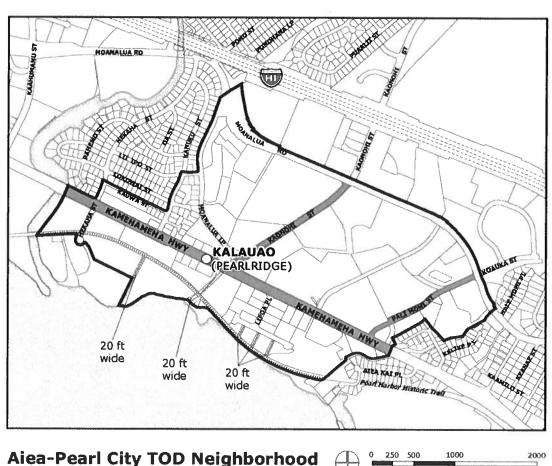


ORDINANCE	

A BILL FOR AN ORDINANCE

SECTION 13. Chapter 21, Article 9, Revised Ordinances of Honolulu 1990 ("Special District Regulations"), is amended by adding a new Exhibit 21-9.23 to read as follows:

"EXHIBIT 21-9.23 Kalauao (Pearlridge) Station Area





Rail Station

0



ORDINANCE			
BILL	49 (2022), CD1		

SECTION 14. Ordinance material to be repealed is bracketed and stricken. New material is underscored. When revising, compiling, or printing this ordinance for inclusion in the Revised Ordinances of Honolulu, the Revisor of Ordinances need not include the brackets, the material that has been bracketed and stricken, or the underscoring.



ORDINANCE		
RII I	49 (2022) CD1	

SECTION 15. This ordinance takes effect upon its approval.

	INTRODUCED BY:
	Tommy Waters (br)
	9
DATE OF INTRODUCTION:	
August 4, 2022	
Honolulu, Hawaiʻi	Councilmembers
APPROVED AS TO FORM AND LEGALI	TY:
Deputy Corporation Counsel	
APPROVED this day of	, 20
Rick Blangiardi, Mayor	
City and County of Honolulu	